GLADE REGIONAL PARK GLADE, BC

DEVELOPMENT PERMIT

LANDSCAPE PLAN - OPTION B

DRAWING LIST:

A 100 EXISTING SITE PLAN


L1.0 LANDSCAPE SITE PLAN

L1.1 PLANT SCHEDULE

L1.2 LANDSCAPE DETAILS

L1.3 UNIT PRICE SCHEDULE

2024.02.22





LARCH LANDSCAPE ARCHITECTURE

Box 1738
Golden, BC V0A 1H0
T: 250.938.7337
E: larchlandscapearchitecture@gmail.com
www.larchlandscapearchitecture.com





ARCHITECTURE

#1 96 Baker Street Nelson BC V1L4G9

Copyright reserved. This design and drawing is the exclusive property of COVER Architectural Collaborative Inc. and cannot be used for any purpose without the written consent of the Architect. This drawing is not to be used for construction until issued for that purpose by the Architect. Prior to commencement of the Work the Contractor shall verify all dimensions, datums and levels to identify any errors and omissions; ascertain any discrepancies between this drawing and the full Contract Documents; and, bring these items to the attention of the Architect for clarification. These drawings must not be scaled. These drawings supercede previous issues.

250 354 4445 coverac.ca

CONSULTANTS

CLIENT

REVISIONS

NumberDescription Date

GLADE REGIONAL PARK

ADDRESS

PROJECT #

DATE 2023.01.25

SHEET SITE PLAN - EXISTING

A100

SITE PLAN - EXISTING 1:200



LEGEND

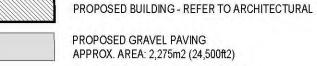


EXISTING VEGETATION TO REMAIN -PROTECT IN PLACE

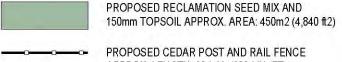


PROPOSED VEGETATION - REFER TO PLANT SCHEDULE





PROPOSED BARRIER FREE PATHWAY APPROX. AREA: 115m2 (1,240ft2) PROPOSED LANDSCAPE OR ANGULAR ROCK MULCH 75mm (3" DEPTH) WITH FYBAR GEOTEXTILE FABRIC APPROX. AREA: 65m2 (700ft2)



APPROX. LENGTH: 60 L.M. (200 LIN. FT) PROPOSED NATURAL STONE RETAINING WALL 400 - 1,000mm HEIGHT. WALLS HIGHER THAN 1.0m BY STRUCTURAL ENGINEER APPROX. LENGTH: 100 L.M. (330 LIN. FT)



LOCAL STONE FEATURE BOULDERS (20) APPROX. 500mm HT x 1500mm L x 500mm W PROPOSED BACKED BENCH

GENERAL NOTES:

1. CONTRACTOR TO LOCATE AND PROTECT ALL EXISTING UTILITIES AND SERVICES, BC ONE CALL 1-800-474-6886.

- 2. ALL WORK AND MATERIALS ARE TO BE IN ACCORDANCE WITH THE CURRENT EDITIONS OF THE CITY OF NELSON LANDSCAPE BYLAW NO.3274, RDCK CONSTRUCTION STANDARDS, AND THE MASTER MUNICIPAL CONSTRUCTION DOCUMENTS (MMCD) REQUIREMENTS.
- 3. CONTRACTOR SHALL VERIFY SITE CONDITIONS PRIOR TO DEMOLITION OR CONSTRUCTION.
- 4. CONTRACTOR TO VERIFY ALL DIMENSIONS AND REPORT ANY DISCREPANCIES TO ENGINEER OR LANDSCAPE ARCHITECT. PROPERTY LINES TO BE VERIFIED PRIOR TO CONSTRUCTION.
- 5. CONTRACTOR IS RESPONSIBLE TO COORDINATE THE STAGING OF CONSTRUCTION ACTIVITIES AND WORK WITH ALL OTHER CONTRACTORS ONSITE, INCLUDING WEEPING TILE DOWNSPOUT LOCATIONS PRIOR TO HARDSCAPE INSTALLATION.
- 6. THE LANDSCAPE ARCHITECT WILL BE NOTIFIED MIN. 48 HOURS PRIOR TO COMMENCEMENT OF WORK.
- 7. THE QUANTITIES LISTED ARE ESTIMATES. CONTRACTOR TO VERIFY ALL QUANTITIES AND REPORT ANY DISCREPANCIES TO ENGINEER OR LANDSCAPE ARCHITECT.
- 8. ANY CHANGES OR ALTERATIONS TO DRAWINGS SHALL BE APPROVED BY LANDSCAPE ARCHITECT.
- 9. CONTRACTOR TO CONFIRM ELEVATION, LOCATION, AND GRADIENT OF
- SURROUNDING GRADES AND PROVIDE A SMOOTH TRANSITION.

10. CONTRACTOR TO BE REGISTERED WITH WORKSAFE BC. **PLANTING NOTES:**

 REFER TO PLANT SCHEDULE FOR DETAILED SPECIES INFORMATION L1. NO PLANT SUBSTITUTIONS ARE PERMITTED WITHOUT WRITTEN APPROVAL BY LANDSCAPE ARCHITECT.

2. CONFINE EQUIPMENT AND WORKERS TO LIMIT OF DISTURBANCE.

3. TURF OR GRASS SEED TO BE PLANTED ADJACENT TO DISTURBED AREAS AND OTHER AREAS OF NEW CONSTRUCTION.

4. PLANT MATERIAL SHALL MEET ALL REQUIREMENTS OF THE LATEST EDITION OF THE CANADIAN NURSERY TRADES ASSOCIATION GUIDE SPECIFICATIONS FOR NURSERY STOCK UNLESS OTHERWISE SPECIFIED.

5. SUPPLY 75mm OF NATURAL COLOUR CEDAR BARK MULCH OR FLAT RIVER ROCK MULCH TO ALL PROPOSED TREE AND SHRUB BEDS.

8. INSTALL 150mm MIN. DEPTH TOPSOIL IN AREAS TO BE SOD OR GRASS

9. TREES AND SHRUBS TO BE GUARANTEED FOR 2 GROWING SEASONS BY CONTRACTOR. ALL REPLACEMENTS TO BE AT CONTRACTOR'S EXPENSE. SUBSTITUTIONS TO BE APPROVED BY LANDSCAPE ARCHITECT.

TOPSOIL NOTES:

1. GROWING MEDIUM FOR ALL TREE, SHRUB, FORBS AND FLOWER BEDS IS TO MEET THE CANADIAN LANDSCAPE SPECIFICATION UNDER THE DESIGNATION 2P.

2. GROWING MEDIUM SHOULD BE CERTIFIED TO IT'S ORIGIN AND VIRTUALLY FREE OF INVASIVE PLANT SEEDS, THEIR REPRODUCTIVE PARTS AND ROOTS, BUILDING MATERIALS, INVASIVE OR NOXIOUS PLANTS, NON COMPOSTED WOOD, WOOD WASTE, INSECT PESTS, PLANT PATHOGENIC ORGANISMS, CHEMICAL POLLUTANTS OR SUBSTANCES AT LEVELS TOXIC TO PLANTS, AND OTHER EXTRANEOUS MATERIALS THAT DETRACT FROM DESIRABLE PHYSICAL AND CHEMICAL PROPERTIES REQUIRED FOR LANDSCAPING

LOAM: NATURAL, FERTILE, FRIABLE, AGRICULTURAL SOIL MEETING FOLLOWING REQUIREMENTS:

- NOT LESS THAN 6% ORGANIC MATERIAL.
- PH VALUE RANGING FROM 5.9 TO 7.0. NON-TOXIC TO PLANT GROWTH.
- E.C.- SALINITY READING NOT EXCEEDING 1.5. SOIL TEXTURE: LOAM SOIL AS DEFINED BY CANADIAN SYSTEM OF SOIL CLASSIFICATION.

PEAT MOSS: DECOMPOSED PLANT MATERIAL, FAIRLY ELASTIC AND HOMOGENEOUS, FREE OF DECOMPOSED COLLOIDAL RESIDUE, WOOD, SULPHUR, AND IRON. MINIMUM OF 80% ORGANIC MATTER BY MASS; PH VALUE BETWEEN 4.5 AND 6.0.

SITE: PREPARED GROWING MEDIUM: SPREAD 50 MM PEAT MOSS AND 100 MM OF SAND EVENLY OVER EXISTING SUBGRADE. MIX THE SPREAD MATERIALS THOROUGHLY TO 150 MM DEPTH BY CULTIVATING OR ROTO-TILLING OR BY HAND METHODS.

LANDSCAPE WATER NOTES:

1. TREES WILL NOT BE PERMANENTLY IRRIGATED. AREAS OF NEW PLANTING WILL BE HAND WATERED BY THE CONTRACTOR FOR A MINIMUM 2 YEAR ESTABLISHMENT PERIOD. WATER TRUCKS WILL ALLOW FOR REGULAR HAND WATERING DURING THE ESTABLISHMENT PERIOD.

PROJECT:

GLADE REGIONAL PARK LANDSCAPE PLAN

LOCATION: 1049 DIVISION ROAD,

GLADE, BC LEGAL DESCRIPTION: SUBLOT 7, DISTRICT LOT 1239, KOOTENAY DISTRICT, PLAN X56, REFERENCE PLAN 43665I



ARCHITECT:

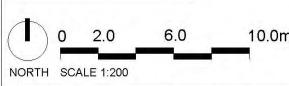


96 BAKER ST SUITE 1, NELSON, BC V1L 4G9 T: 250.354.4445





NOTE: ORIGINAL SIZE ARCH D (24x36")



ISSUED FOR: DEVELOPMENT PERMIT

2024-02-22

NOT FOR CONSTRUCTION

REVISIONS: NO. DESCRIPTION.	DATE.	BY
1.INTERNAL TEAM REVIEW	2022-06-24	JJ
2. CLIENT REVIEW	2022-07-06	JJ
3. DEVELOPMENT PERMIT	2023-02-06	JJ
4. DEVELOPMENT PERMIT - OPTION B	2024-02-22	JJ

DESIGNED BY: JJ

DRAWING TITLE: OPTION B LANDSCAPE PLAN

PLANT SCHEDULE

SYMBOL	CODE	BOTANICAL / COMMON NAME	CONT	CAL	SIZE	QTY
TREES						
-(0)	LAR SIB	Larix sibirica / Siberian Larch			2.0m HT.	1
	PIN PON	Pinus ponderosa / Ponderosa Pine	3-1		2.0m HT.	4
Auto	PIN MOU	Pinus uncinata / Mountain Pine	C: - 10		1.5m HT.	6
Son Control of the Co	POP TRE	Populus tremuloides / Trembling Aspen	N/A	75mm		9
	POP ABN	Populus x 'Assiniboine' / Assiniboine Poplar	-,2	75mm		5
SYMBOL	CODE	BOTANICAL / COMMON NAME	CONT			QTY
SHRUBS						
	AME SER	Amelanchier alnifolia / Saskatoon	#2 CONT.			6
· On-year	CAL KAR	Calamagrostis x acutiflora `Karl Foerster` / Feather Reed Grass	#2 CONT.			3
0	COR MID	Cornus sanguinea 'Midwinter Fire' / Midwinter Fire Bloodtwig Dogwood	#2 CONT.			1
	PIN CO2	Pinus mugo `Compacta` / Dwarf Mugo Pine	#5 CONT.			1



ALL DISTURBED EXPOSED SOILS TO BE HYDROSEEDED WITH THE FOLLOWING RESTORATION SEED MIX: 25% BLUEBUNCH WHEATGRASS 25% ROUGH FESCUE 25% JUNE GRASS 25% SLENDER WHEATGRASS

TO BE SEEDED AT 50KG/HECTARE

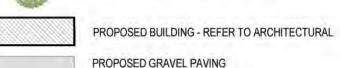
LEGEND

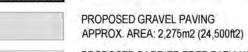


EXISTING VEGETATION TO REMAIN -PROTECT IN PLACE



PROPOSED VEGETATION - REFER TO PLANT SCHEDULE

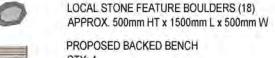




PROPOSED BARRIER FREE PATHWAY APPROX. AREA: 92m2 (990ft2) PROPOSED WOOD OR ANGULAR ROCK MULCH 75mm (3" DEPTH) WITH FYBAR GEOTEXTILE FABRIC APPROX. AREA: 160m2 (1725ft2) PROPOSED RECLAMATION SEED MIX AND

150mm TOPSOIL APPROX, AREA: 350m2 (3,770 ft2) PROPOSED CEDAR POST AND RAIL FENCE

APPROX. LENGTH: 60 L.M. (200 LIN. FT) PROPOSED NATURAL STONE RETAINING WALL 400 - 1,000mm HEIGHT. WALLS HIGHER THAN 1.0m BY STRUCTURAL ENGINEER APPROX. LENGTH: 120 L.M. (390 LIN. FT)



GENERAL NOTES:

- 1. CONTRACTOR TO LOCATE AND PROTECT ALL EXISTING UTILITIES AND SERVICES, BC ONE CALL 1-800-474-6886.
- 2. ALL WORK AND MATERIALS ARE TO BE IN ACCORDANCE WITH THE CURRENT EDITIONS OF THE CITY OF NELSON LANDSCAPE BYLAW NO.3274, RDCK CONSTRUCTION STANDARDS, AND THE MASTER MUNICIPAL CONSTRUCTION DOCUMENTS (MMCD) REQUIREMENTS.
- 3. CONTRACTOR SHALL VERIFY SITE CONDITIONS PRIOR TO DEMOLITION OR CONSTRUCTION.
- 4. CONTRACTOR TO VERIFY ALL DIMENSIONS AND REPORT ANY DISCREPANCIES TO ENGINEER OR LANDSCAPE ARCHITECT. PROPERTY LINES TO BE VERIFIED PRIOR TO CONSTRUCTION.
- CONTRACTOR IS RESPONSIBLE TO COORDINATE THE STAGING OF CONSTRUCTION ACTIVITIES AND WORK WITH ALL OTHER CONTRACTORS ONSITE, INCLUDING WEEPING TILE DOWNSPOUT LOCATIONS PRIOR TO HARDSCAPE INSTALLATION.
- 6. THE LANDSCAPE ARCHITECT WILL BE NOTIFIED MIN. 48 HOURS PRIOR TO COMMENCEMENT OF WORK.
- 7. THE QUANTITIES LISTED ARE ESTIMATES. CONTRACTOR TO VERIFY ALL QUANTITIES AND REPORT ANY DISCREPANCIES TO ENGINEER OR LANDSCAPE ARCHITECT.
- 8. ANY CHANGES OR ALTERATIONS TO DRAWINGS SHALL BE APPROVED BY LANDSCAPE ARCHITECT.
- 9. CONTRACTOR TO CONFIRM ELEVATION, LOCATION, AND GRADIENT OF SURROUNDING GRADES AND PROVIDE A SMOOTH TRANSITION.
- 10. CONTRACTOR TO BE REGISTERED WITH WORKSAFE BC.

PLANTING NOTES:

 REFER TO PLANT SCHEDULE FOR DETAILED SPECIES INFORMATION L1.1. NO PLANT SUBSTITUTIONS ARE PERMITTED WITHOUT WRITTEN APPROVAL BY LANDSCAPE ARCHITECT.

2. CONFINE EQUIPMENT AND WORKERS TO LIMIT OF DISTURBANCE.

3. TURF OR GRASS SEED TO BE PLANTED ADJACENT TO DISTURBED AREAS AND OTHER AREAS OF NEW CONSTRUCTION.

4. PLANT MATERIAL SHALL MEET ALL REQUIREMENTS OF THE LATEST EDITION OF THE CANADIAN NURSERY TRADES ASSOCIATION GUIDE SPECIFICATIONS FOR NURSERY STOCK UNLESS OTHERWISE SPECIFIED.

5. SUPPLY 75mm OF NATURAL COLOUR CEDAR BARK MULCH OR FLAT RIVER ROCK MULCH TO ALL PROPOSED TREE AND SHRUB BEDS.

8. INSTALL 150mm MIN. DEPTH TOPSOIL IN AREAS TO BE SOD OR GRASS

9. TREES AND SHRUBS TO BE GUARANTEED FOR 2 GROWING SEASONS BY CONTRACTOR, ALL REPLACEMENTS TO BE AT CONTRACTOR'S EXPENSE. SUBSTITUTIONS TO BE APPROVED BY LANDSCAPE ARCHITECT.

TOPSOIL NOTES:

1. GROWING MEDIUM FOR ALL TREE, SHRUB, FORBS AND FLOWER BEDS IS TO MEET THE CANADIAN LANDSCAPE SPECIFICATION UNDER THE DESIGNATION 2P.

2. GROWING MEDIUM SHOULD BE CERTIFIED TO IT'S ORIGIN AND VIRTUALLY FREE OF INVASIVE PLANT SEEDS, THEIR REPRODUCTIVE PARTS AND ROOTS, BUILDING MATERIALS, INVASIVE OR NOXIOUS PLANTS, NON COMPOSTED WOOD, WOOD WASTE, INSECT PESTS, PLANT PATHOGENIC ORGANISMS, CHEMICAL POLLUTANTS OR SUBSTANCES AT LEVELS TOXIC TO PLANTS, AND OTHER EXTRANEOUS MATERIALS THAT DETRACT FROM DESIRABLE PHYSICAL AND CHEMICAL PROPERTIES REQUIRED FOR LANDSCAPING

LOAM: NATURAL, FERTILE, FRIABLE, AGRICULTURAL SOIL MEETING FOLLOWING REQUIREMENTS:

- NOT LESS THAN 6% ORGANIC MATERIAL.
- PH VALUE RANGING FROM 5.9 TO 7.0.
- NON-TOXIC TO PLANT GROWTH.
- E.C.- SALINITY READING NOT EXCEEDING 1.5. SOIL TEXTURE: LOAM SOIL AS DEFINED BY CANADIAN SYSTEM OF SOIL CLASSIFICATION.

PEAT MOSS: DECOMPOSED PLANT MATERIAL, FAIRLY ELASTIC AND HOMOGENEOUS, FREE OF DECOMPOSED COLLOIDAL RESIDUE, WOOD, SULPHUR, AND IRON. MINIMUM OF 80% ORGANIC MATTER BY MASS; PH VALUE BETWEEN 4.5 AND 6.0.

SITE: PREPARED GROWING MEDIUM: SPREAD 50 MM PEAT MOSS AND 100 MM OF SAND EVENLY OVER EXISTING SUBGRADE, MIX THE SPREAD MATERIALS THOROUGHLY TO 150 MM DEPTH BY CULTIVATING OR ROTO-TILLING OR BY HAND METHODS.

LANDSCAPE WATER NOTES:

1. TREES WILL NOT BE PERMANENTLY IRRIGATED. AREAS OF NEW PLANTING WILL BE HAND WATERED BY THE CONTRACTOR FOR A MINIMUM 2 YEAR ESTABLISHMENT PERIOD. WATER TRUCKS WILL ALLOW FOR REGULAR HAND WATERING DURING THE ESTABLISHMENT PERIOD.

PROJECT:

GLADE REGIONAL PARK LANDSCAPE PLAN

LOCATION: 1049 DIVISION ROAD,

GLADE, BC

LEGAL DESCRIPTION: SUBLOT 7, DISTRICT LOT 1239, KOOTENAY DISTRICT, PLAN X56, REFERENCE PLAN 43665I

CONTEXT MAP:



ARCHITECT:



T: 250.354.4445



GOLDEN, BC



NOTE: ORIGINAL SIZE ARCH D (24x36") HALF SIZE SET IF PLOTTED ON 11x17 SIZE SHEET

0 2.0 6.0 NORTH SCALE 1:200

ISSUED FOR: DEVELOPMENT PERMIT

2024-02-22


NOT FOR CONSTRUCTION

REVISIONS: NO. DESCRIPTION.	DATE.	BY
1.INTERNAL TEAM REVIEW	2022-06-24	JJ
2. CLIENT REVIEW	2022-07-06	JJ
3. DEVELOPMENT PERMIT	2023-02-06	JJ
4. DEVELOPMENT PERMIT - OPTION B	2024-02-22	JJ

DESIGNED BY: JJ

DRAWING TITLE : PLANT SCHEDULE










L1.2 N.T.S.



4 PROPOSED WASHROOM N.T.S.

ACCESSIBLE PATH

LEGEND



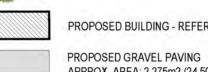
EXISTING VEGETATION TO REMAIN -PROTECT IN PLACE



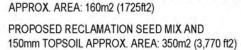
PROPOSED VEGETATION - REFER TO PLANT SCHEDULE



PROPOSED BUILDING - REFER TO ARCHITECTURAL



APPROX. AREA: 2,275m2 (24,500ft2) PROPOSED BARRIER FREE PATHWAY APPROX. AREA: 92m2 (990ft2) PROPOSED WOOD OR ANGULAR ROCK MULCH 75mm (3" DEPTH) WITH FYBAR GEOTEXTILE FABRIC





PROPOSED CEDAR POST AND RAIL FENCE APPROX. LENGTH: 60 L.M. (200 LIN. FT) PROPOSED NATURAL STONE RETAINING WALL 400 - 1,000mm HEIGHT. WALLS HIGHER THAN 1.0m BY STRUCTURAL ENGINEER APPROX. LENGTH: 120 L.M. (390 LIN. FT) LOCAL STONE FEATURE BOULDERS (18)



APPROX. 500mm HT x 1500mm L x 500mm W PROPOSED BACKED BENCH

GENERAL NOTES:

- 1. CONTRACTOR TO LOCATE AND PROTECT ALL EXISTING UTILITIES AND SERVICES, BC ONE CALL 1-800-474-6886.
- 2. ALL WORK AND MATERIALS ARE TO BE IN ACCORDANCE WITH THE CURRENT EDITIONS OF THE CITY OF NELSON LANDSCAPE BYLAW NO.3274, RDCK CONSTRUCTION STANDARDS, AND THE MASTER MUNICIPAL CONSTRUCTION DOCUMENTS (MMCD) REQUIREMENTS.
- 3. CONTRACTOR SHALL VERIFY SITE CONDITIONS PRIOR TO DEMOLITION OR CONSTRUCTION.
- 4. CONTRACTOR TO VERIFY ALL DIMENSIONS AND REPORT ANY DISCREPANCIES TO ENGINEER OR LANDSCAPE ARCHITECT. PROPERTY LINES TO BE VERIFIED PRIOR TO CONSTRUCTION.
- 5. CONTRACTOR IS RESPONSIBLE TO COORDINATE THE STAGING OF CONSTRUCTION ACTIVITIES AND WORK WITH ALL OTHER CONTRACTORS ONSITE, INCLUDING WEEPING TILE DOWNSPOUT LOCATIONS PRIOR TO HARDSCAPE INSTALLATION.
- 6. THE LANDSCAPE ARCHITECT WILL BE NOTIFIED MIN. 48 HOURS PRIOR TO COMMENCEMENT OF WORK.
- 7. THE QUANTITIES LISTED ARE ESTIMATES. CONTRACTOR TO VERIFY ALL QUANTITIES AND REPORT ANY DISCREPANCIES TO ENGINEER OR LANDSCAPE ARCHITECT.
- 8. ANY CHANGES OR ALTERATIONS TO DRAWINGS SHALL BE APPROVED BY LANDSCAPE ARCHITECT.
- 9. CONTRACTOR TO CONFIRM ELEVATION, LOCATION, AND GRADIENT OF SURROUNDING GRADES AND PROVIDE A SMOOTH TRANSITION.
- 10. CONTRACTOR TO BE REGISTERED WITH WORKSAFE BC.

PLANTING NOTES:

1. REFER TO PLANT SCHEDULE FOR DETAILED SPECIES INFORMATION L1.1. NO PLANT SUBSTITUTIONS ARE PERMITTED WITHOUT WRITTEN APPROVAL BY LANDSCAPE ARCHITECT.

2. CONFINE EQUIPMENT AND WORKERS TO LIMIT OF DISTURBANCE.

3. TURF OR GRASS SEED TO BE PLANTED ADJACENT TO DISTURBED AREAS AND OTHER AREAS OF NEW CONSTRUCTION.

4. PLANT MATERIAL SHALL MEET ALL REQUIREMENTS OF THE LATEST EDITION OF THE CANADIAN NURSERY TRADES ASSOCIATION GUIDE SPECIFICATIONS FOR NURSERY STOCK UNLESS OTHERWISE SPECIFIED.

5. SUPPLY 75mm OF NATURAL COLOUR CEDAR BARK MULCH OR FLAT RIVER ROCK MULCH TO ALL PROPOSED TREE AND SHRUB BEDS.

8. INSTALL 150mm MIN. DEPTH TOPSOIL IN AREAS TO BE SOD OR GRASS

9. TREES AND SHRUBS TO BE GUARANTEED FOR 2 GROWING SEASONS BY CONTRACTOR. ALL REPLACEMENTS TO BE AT CONTRACTOR'S EXPENSE. SUBSTITUTIONS TO BE APPROVED BY LANDSCAPE ARCHITECT.

TOPSOIL NOTES:

1. GROWING MEDIUM FOR ALL TREE, SHRUB, FORBS AND FLOWER BEDS IS TO MEET THE CANADIAN LANDSCAPE SPECIFICATION UNDER THE DESIGNATION 2P.

2. GROWING MEDIUM SHOULD BE CERTIFIED TO IT'S ORIGIN AND VIRTUALLY FREE OF INVASIVE PLANT SEEDS, THEIR REPRODUCTIVE PARTS AND ROOTS, BUILDING MATERIALS, INVASIVE OR NOXIOUS PLANTS, NON COMPOSTED WOOD, WOOD WASTE, INSECT PESTS, PLANT PATHOGENIC ORGANISMS, CHEMICAL POLLUTANTS OR SUBSTANCES AT LEVELS TOXIC TO PLANTS, AND OTHER EXTRANEOUS MATERIALS THAT DETRACT FROM DESIRABLE PHYSICAL AND CHEMICAL PROPERTIES REQUIRED FOR LANDSCAPING PURPOSES.

LOAM: NATURAL, FERTILE, FRIABLE, AGRICULTURAL SOIL MEETING

- FOLLOWING REQUIREMENTS: NOT LESS THAN 6% ORGANIC MATERIAL.
- PH VALUE RANGING FROM 5.9 TO 7.0.
- NON-TOXIC TO PLANT GROWTH.
- E.C.- SALINITY READING NOT EXCEEDING 1.5. SOIL TEXTURE: LOAM SOIL AS DEFINED BY CANADIAN SYSTEM OF SOIL CLASSIFICATION.

PEAT MOSS: DECOMPOSED PLANT MATERIAL, FAIRLY ELASTIC AND HOMOGENEOUS, FREE OF DECOMPOSED COLLOIDAL RESIDUE, WOOD, SULPHUR, AND IRON. MINIMUM OF 80% ORGANIC MATTER BY MASS; PH VALUE BETWEEN 4.5 AND 6.0.

SITE: PREPARED GROWING MEDIUM: SPREAD 50 MM PEAT MOSS AND 100 MM OF SAND EVENLY OVER EXISTING SUBGRADE. MIX THE SPREAD MATERIALS THOROUGHLY TO 150 MM DEPTH BY CULTIVATING OR ROTO-TILLING OR BY HAND METHODS.

LANDSCAPE WATER NOTES:

1. TREES WILL NOT BE PERMANENTLY IRRIGATED. AREAS OF NEW PLANTING WILL BE HAND WATERED BY THE CONTRACTOR FOR A MINIMUM 2 YEAR ESTABLISHMENT PERIOD. WATER TRUCKS WILL ALLOW FOR REGULAR HAND WATERING DURING THE ESTABLISHMENT PERIOD.

PROJECT:

GLADE REGIONAL PARK LANDSCAPE PLAN

LOCATION: 1049 DIVISION ROAD,

GLADE, BC LEGAL DESCRIPTION: SUBLOT 7, DISTRICT LOT 1239, KOOTENAY DISTRICT, PLAN X56, REFERENCE PLAN 43665I

CONTEXT MAP:



ARCHITECT:




96 BAKER ST SUITE 1, NELSON, BC V1L 4G9 T: 250.354.4445

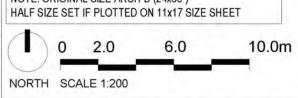
BCSLA 563 LANDSCAPE ARCHITECT

250.938.7337

GOLDEN, BC



NOTE: ORIGINAL SIZE ARCH D (24x36")



ISSUED FOR: DEVELOPMENT PERMIT

2024-02-22 DATE:

NOT FOR CONSTRUCTION

REVISIONS:		
NO. DESCRIPTION.	DATE.	BY
1.INTERNAL TEAM REVIEW	2022-06-24	JJ
2. CLIENT REVIEW	2022-07-06	JJ
3. DEVELOPMENT PERMIT	2023-02-06	JJ
4. DEVELOPMENT PERMIT - OPTION B	2024-02-22	JJ

DESIGNED BY: JJ

DRAWING TITLE : LANDSCAPE PRECEDENTS/ PARK STANDARDS



GLADE REGIONAL PARK

Unit Price Schedule - Option B

22-Feb-24

NO.	ITEM/DESCRIPTION	QTY	UNIT	UNIT \$	COMMENTS	TOTAL \$
1.00	MOBILIZATION + DEMOBILIZATION					
1.01	Mobilization, Demobilization	1	ALLOW		Includes contractor mobilization and demobilization	
					SUBTOTAL MOBILIZATION + DEMOBLIZATION	
2.00	SITE WORK					
2.01	Construct New Precast Washroom	1	EA		Construct new pre-cast concrete washroom.	
2.02	Construct Gravel Parking Lot	2275	SQ.M		Gravel parking lot construction includes subgrade preparation, S&I of: granular base course installation 150mm depth 20mm road crush compacted to 98% S.P.D, 150mm subgrade compacted to 98% S.P.D.	
2.03	Construct Barrier Free Pathway/Trails	100	SQ.M		Supply and install crushed stone walkway to 150mm depth. Includes grading, subbase preparation, installation of Typar weed barrier fabric, and compaction to 98% S.P.D. Option to go to asphalt paving if in budget.	
2.04	Information Signage	1	EA		Install owner supplied information kiosk signage	
2.05	New Garbage/Recycling Receptacles	2	EA		Supply and install Haul-All garbage/recycling receptacles	
2.06	New Accessible Picnic Tables	4	EA		Supply and install accessible picnic table per RDCK specifications	
2.07	New Backed Benches	4	EA		Supply and install backed benches per RDCK specifications	
2.08	Feature Boulders	20	EA		Local stone boulders as approved by Landscape Architect . Feature boulder selection and final placement to be in coordination with Landscape Architect. Approximately 600mm H x 1000mm L x 500mm W	
2.09	Retaining Wall	100	L.M.		Per Geotechnical/Civil	
2.10	Bike Rack	1	EA		Supply and install bike racks.	
2.11	Split Cedar Fence	60	LM		Supply and installsplit cedar post and rail fence per RDCK standard.	
2.12	Deciduous Trees	14	EA		Per plant schedule in contract documents and specifications. Includes 2 year warranty.	
2.13	Coniferous Trees	11	EA		Per plant schedule in contract documents and specifications. Includes 2 year warranty.	
2.14	Shrubs	8	EA		Per plant schedule in contract documents and specifications. Includes 2 year warranty.	
2.15	Mulch	100	SQ.M		Flat river rock mulch including landscape fabric underlay.	
2.16	Native Seed Mix and Topsoil	325	SQ.M		Allowance for topsoil placement to 150mm depth to estimate 425 sq.m, hydroseeding of native seed mix per RDCK standard.	
					SUBTOTAL SITE WORK	
					ESTIMATED TOTAL	

Notes:

- 1. This is a preliminary opinion of probable costs, not a guaranteed cost figure.
- 2. This cost estimate is based on detailed design plans 2024-02-22.
- 3. Cost estimate does not include; haulage, maintenance, unforeseen site conditions, and other costs associated with construction phasing and staging.
- 4. All costs include supply and installation unless otherwise noted.
- 5. All costs are exclusive of GST.

LEGEND



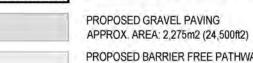
EXISTING VEGETATION TO REMAIN -PROTECT IN PLACE



PROPOSED VEGETATION - REFER TO PLANT SCHEDULE

PROPOSED BUILDING - REFER TO ARCHITECTURAL





PROPOSED BARRIER FREE PATHWAY APPROX. AREA: 92m2 (990ft2) PROPOSED WOOD OR ANGULAR ROCK MULCH 75mm (3" DEPTH) WITH FYBAR GEOTEXTILE FABRIC APPROX. AREA: 160m2 (1725ft2)

PROPOSED RECLAMATION SEED MIX AND 150mm TOPSOIL APPROX, AREA: 350m2 (3,770 ft2) PROPOSED CEDAR POST AND RAIL FENCE

APPROX. LENGTH: 60 L.M. (200 LIN. FT) PROPOSED NATURAL STONE RETAINING WALL 400 - 1,000mm HEIGHT, WALLS HIGHER THAN 1.0m BY STRUCTURAL ENGINEER

APPROX. LENGTH: 120 L.M. (390 LIN. FT) LOCAL STONE FEATURE BOULDERS (18) APPROX. 500mm HT x 1500mm L x 500mm W PROPOSED BACKED BENCH

GENERAL NOTES:

- 1. CONTRACTOR TO LOCATE AND PROTECT ALL EXISTING UTILITIES AND SERVICES, BC ONE CALL 1-800-474-6886.
- 2. ALL WORK AND MATERIALS ARE TO BE IN ACCORDANCE WITH THE CURRENT EDITIONS OF THE CITY OF NELSON LANDSCAPE BYLAW NO.3274, RDCK CONSTRUCTION STANDARDS, AND THE MASTER MUNICIPAL CONSTRUCTION DOCUMENTS (MMCD) REQUIREMENTS.
- 3. CONTRACTOR SHALL VERIFY SITE CONDITIONS PRIOR TO DEMOLITION OR CONSTRUCTION.
- 4. CONTRACTOR TO VERIFY ALL DIMENSIONS AND REPORT ANY DISCREPANCIES TO ENGINEER OR LANDSCAPE ARCHITECT. PROPERTY LINES TO BE VERIFIED PRIOR TO CONSTRUCTION.
- CONTRACTOR IS RESPONSIBLE TO COORDINATE THE STAGING OF CONSTRUCTION ACTIVITIES AND WORK WITH ALL OTHER CONTRACTORS ONSITE, INCLUDING WEEPING TILE DOWNSPOUT LOCATIONS PRIOR TO HARDSCAPE INSTALLATION.
- 6. THE LANDSCAPE ARCHITECT WILL BE NOTIFIED MIN. 48 HOURS PRIOR TO COMMENCEMENT OF WORK.
- 7. THE QUANTITIES LISTED ARE ESTIMATES. CONTRACTOR TO VERIFY ALL QUANTITIES AND REPORT ANY DISCREPANCIES TO ENGINEER OR LANDSCAPE ARCHITECT.
- 8. ANY CHANGES OR ALTERATIONS TO DRAWINGS SHALL BE APPROVED BY LANDSCAPE ARCHITECT.
- 9. CONTRACTOR TO CONFIRM ELEVATION, LOCATION, AND GRADIENT OF SURROUNDING GRADES AND PROVIDE A SMOOTH TRANSITION.
- 10. CONTRACTOR TO BE REGISTERED WITH WORKSAFE BC.

PLANTING NOTES:

 REFER TO PLANT SCHEDULE FOR DETAILED SPECIES INFORMATION L1.1. NO PLANT SUBSTITUTIONS ARE PERMITTED WITHOUT WRITTEN APPROVAL BY LANDSCAPE ARCHITECT.

2. CONFINE EQUIPMENT AND WORKERS TO LIMIT OF DISTURBANCE.

3. TURF OR GRASS SEED TO BE PLANTED ADJACENT TO DISTURBED AREAS AND OTHER AREAS OF NEW CONSTRUCTION.

4. PLANT MATERIAL SHALL MEET ALL REQUIREMENTS OF THE LATEST EDITION OF THE CANADIAN NURSERY TRADES ASSOCIATION GUIDE SPECIFICATIONS FOR NURSERY STOCK UNLESS OTHERWISE SPECIFIED.

5. SUPPLY 75mm OF NATURAL COLOUR CEDAR BARK MULCH OR FLAT RIVER ROCK MULCH TO ALL PROPOSED TREE AND SHRUB BEDS.

8. INSTALL 150mm MIN. DEPTH TOPSOIL IN AREAS TO BE SOD OR GRASS

9. TREES AND SHRUBS TO BE GUARANTEED FOR 2 GROWING SEASONS BY CONTRACTOR, ALL REPLACEMENTS TO BE AT CONTRACTOR'S EXPENSE. SUBSTITUTIONS TO BE APPROVED BY LANDSCAPE ARCHITECT.

TOPSOIL NOTES:

1. GROWING MEDIUM FOR ALL TREE, SHRUB, FORBS AND FLOWER BEDS IS TO MEET THE CANADIAN LANDSCAPE SPECIFICATION UNDER THE DESIGNATION 2P.

2. GROWING MEDIUM SHOULD BE CERTIFIED TO IT'S ORIGIN AND VIRTUALLY FREE OF INVASIVE PLANT SEEDS, THEIR REPRODUCTIVE PARTS AND ROOTS, BUILDING MATERIALS, INVASIVE OR NOXIOUS PLANTS, NON COMPOSTED WOOD, WOOD WASTE, INSECT PESTS, PLANT PATHOGENIC ORGANISMS, CHEMICAL POLLUTANTS OR SUBSTANCES AT LEVELS TOXIC TO PLANTS, AND OTHER EXTRANEOUS MATERIALS THAT DETRACT FROM DESIRABLE PHYSICAL AND CHEMICAL PROPERTIES REQUIRED FOR LANDSCAPING

LOAM: NATURAL, FERTILE, FRIABLE, AGRICULTURAL SOIL MEETING FOLLOWING REQUIREMENTS:

- NOT LESS THAN 6% ORGANIC MATERIAL.
- PH VALUE RANGING FROM 5.9 TO 7.0. NON-TOXIC TO PLANT GROWTH.
- E.C.- SALINITY READING NOT EXCEEDING 1.5. SOIL TEXTURE: LOAM SOIL AS DEFINED BY CANADIAN SYSTEM OF SOIL

CLASSIFICATION. PEAT MOSS: DECOMPOSED PLANT MATERIAL, FAIRLY ELASTIC AND HOMOGENEOUS, FREE OF DECOMPOSED COLLOIDAL RESIDUE, WOOD, SULPHUR, AND IRON. MINIMUM OF 80% ORGANIC MATTER BY MASS; PH VALUE BETWEEN 4.5 AND 6.0.

SITE: PREPARED GROWING MEDIUM: SPREAD 50 MM PEAT MOSS AND 100 MM OF SAND EVENLY OVER EXISTING SUBGRADE, MIX THE SPREAD MATERIALS THOROUGHLY TO 150 MM DEPTH BY CULTIVATING OR ROTO-TILLING OR BY HAND METHODS.

LANDSCAPE WATER NOTES:

1. TREES WILL NOT BE PERMANENTLY IRRIGATED. AREAS OF NEW PLANTING WILL BE HAND WATERED BY THE CONTRACTOR FOR A MINIMUM 2 YEAR ESTABLISHMENT PERIOD. WATER TRUCKS WILL ALLOW FOR REGULAR HAND WATERING DURING THE ESTABLISHMENT PERIOD.

PROJECT:

GLADE REGIONAL PARK LANDSCAPE PLAN

LOCATION: 1049 DIVISION ROAD,

GLADE, BC

LEGAL DESCRIPTION: SUBLOT 7, DISTRICT LOT 1239, KOOTENAY DISTRICT, PLAN X56, REFERENCE PLAN 43665I

CONTEXT MAP:



ARCHITECT:



96 BAKER ST SUITE 1, NELSON, BC V1L 4G9 T: 250.354.4445 LANDSCAPE ARCHITECT



GOLDEN, BC



NOTE: ORIGINAL SIZE ARCH D (24x36") HALF SIZE SET IF PLOTTED ON 11x17 SIZE SHEET 0 2.0 6.0 10.0m

NORTH SCALE 1:200

ISSUED FOR: DEVELOPMENT PERMIT

2024-02-22

NOT FOR CONSTRUCTION

REVISIONS: NO. DESCRIPTION.	DATE.	BY
1.INTERNAL TEAM REVIEW	2022-06-24	JJ
2. CLIENT REVIEW	2022-07-06	JJ
3. DEVELOPMENT PERMIT	2023-02-06	JJ
4. DEVELOPMENT PERMIT - OPTION B	2024-02-22	JJ

DESIGNED BY: JJ

UNIT PRICE SCHEDULE